
240 ACRES HUTCHINSON COUNTY LAND - WEDNESDAY, NOVEMBER 2ND AT 10:30AM -



"We Sell The Earth And Everything On It!" 800.251.3111 | Marion, SD | WiemanAuction.com Wieman Land & Auction Inc., 44628 SD HWY 44, Marion SD 57043



240 -ACRES LOCATED IN ODESSA TWP - YANKTON & SWEET TWP. - HUTCHINSON COUNTY OFFERED IN 4-TRACTS – POWERFUL- TILLABLE LAND – PASTURE – IMPROVED ACREAGE ALL AT AUCTION

Our family has decided to sell the following property at public auction located at the Wieman Auction Facility located from Marion, SD go 1-mile south ½ mile west on Hwy. 44 on:

WEDNESDAY NOVEMBER 2ND

10:30 A.M.

It is our privilege to offer these unique tracts of land offering something for nearly every type of land buyer. Offered in small and large tracts the property offers top-quality, excellent eye appeal tillable land, rolling pasture, and a 5-Bedroom home with full set of buildings all located on Hutchinson – Yankton County Line. Come take a look!

TRACT ONE: 145-ACRES ALL TILLABLE HUTCHINSON COUNTY LAND

LEGAL: The SW ¼ except Sayler Tract 1 (15-acres) in Section 34, 97-57 Hutchinson County, SD **LOCATION**: From Menno, SD go 4 ½ miles south on 431st Ave east side of the road.

- 143-acres tillable balance in road right of ways.
- Soil production rating of 85.1. Predominant soils Clarno-Bonilla (88) and Tetonka and Whitewood loams (73)
- 87% of this tract (126-acres) has one soil type that provides for ease of management and predictable yield potential. Great Eye Appeal. Well farmed and maintained.
- If sold separate buyer will settle on acres as reflected by survey.
- Annual Taxes are estimated at \$2,910. New buyer able to farm or lease out for the 2023
- Base & Yield, wetland maps, title insurance and other pertinent info can be found in the buyers packet.
- If your going to buy land buy the best available and here it is!

TRACT TWO: 15-ACRES IMPROVED

LEGAL: Sayler Tract 1 in the SW ¼ of Section 34, 97-57 Hutchinson County, South Dakota. **LOCATION**: 29098 431ST AVE. MENNO, SD 57045

- 1917 2-Story Home with 1827 sq ft with 5-bedrooms. Addition added in 1988. Newer Steel Roof, nice floor plan, LP Gas heat, Rural Water.
- Outbuildings include 2-stall garage, 28 X 60 Quanset, 28 X 38 barn w/lean-tos, 20 X 56 open front cattle shed, Grain Bins, other livestock and storage buildings.
- Large and established tree grove, great acreage for livestock, all acres in grass/hay
- Annual Taxes estimated at \$1,100 per year. Buyer will receive full possession upon closing
- Home and outbuildings are sold in AS-IS condition. Open houses will be held to view the home and buildings.

TRACT THREE: 80-ACRES YANKTON COUNTY

LEGAL: The N ½ of the NW ¼ of Section 3, 96-57 Yankton County, South Dakota.

LOCATION: Directly south of Tract 1 & 2

- 30.23 acres tillable, 45.90 acres in Pasture balance in Road Right of Way.
- Soil rating of 64.6 on the entire tract. Predominant soils Clarno-Crossplain-Davison (82) on tillable land and Ethan-Davis loams in pasture (42)

- Stock dam and large dam for water source. Useable fences with hot wire.
- New buyer able to farm or lease out for 2023 crop year. Annual Taxes are \$1,308.74.

TRACT FOUR: 240-ACRES COMBINATION OF TRACTS 1-3

LEGAL: The SW ¼ of Section 34, 97-57 Hutchinson County, and the N ½ of the NW ¼ of Section 3, 96-57 Yankton County, South Dakota.

- If sold as one unit buyer will settle on taxable acres and no survey's will be completed.
- Annual Taxes on the entire unit are \$4,874.04.
- Opportunity to have a well-balanced crop and livestock farm with a large home and outbuildings. Come take a look at all the possibilities.

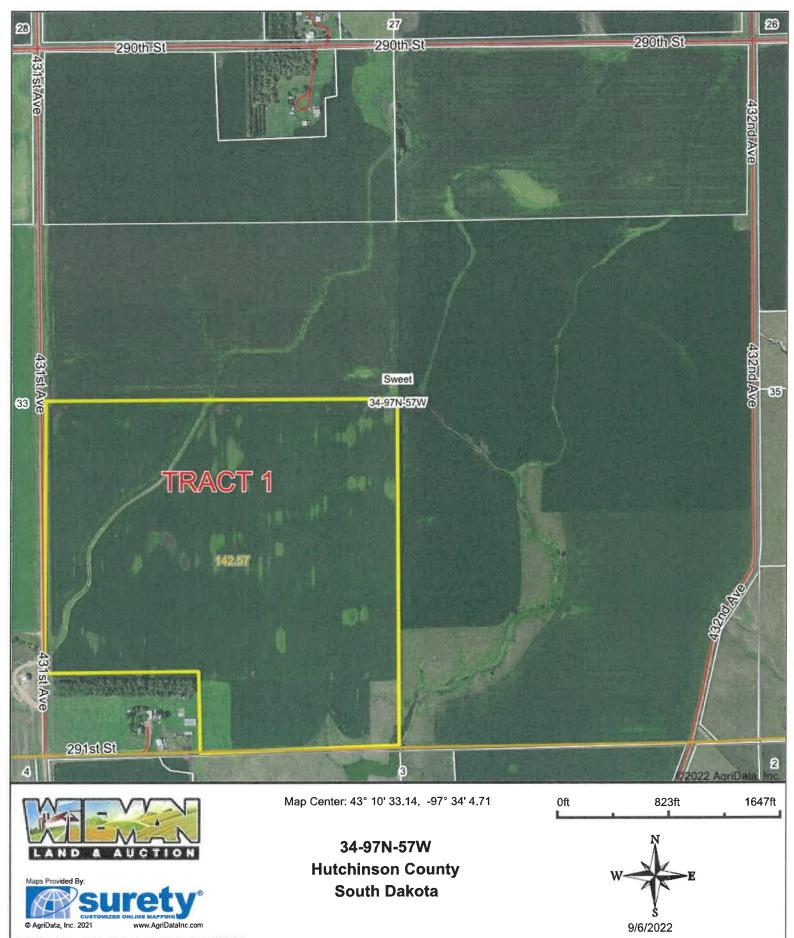
TO INSPECT THE PROPERTY: Open houses will be held on Tuesday Oct. 18th & 25th from 4:00 to 6:00 p.m. to inspect the home and outbuildings or by calling the auctioneers at 800-251-3111 to set-up a private showing. Bare land buyers can inspect the property at your convenience. Buyers packets are available by calling the auctioneers and can be mailed out. Drone video footage and buyers packets are available at www.wiemanauction.com

TERMS: Cash sale on all tracts with a 15% (non-refundable) down payment auction day with the closing on all Hutchinson County Land on December 30, 2022. Yankton County Land will close on January 2nd 2023. Warranty deed to be granted with the cost of title insurance split 50-50 between buyer and seller. Seller to pay the 2022 taxes in full. New buyer will be responsible for all 2023 taxes due in 2024. Property sold subject to owners approval and all easements and restrictions of record. Auctioneers represent the sellers. Remember auction held indoors at the Wieman Auction Facility.

EDWARD SAYLER FAMILY – OWNERS

Wieman Land & Auction Co. Inc. Marion, SD 800-251-3111 www.wiemanauction.com Bertsch Law Office Closing Attorney 605-387-5658

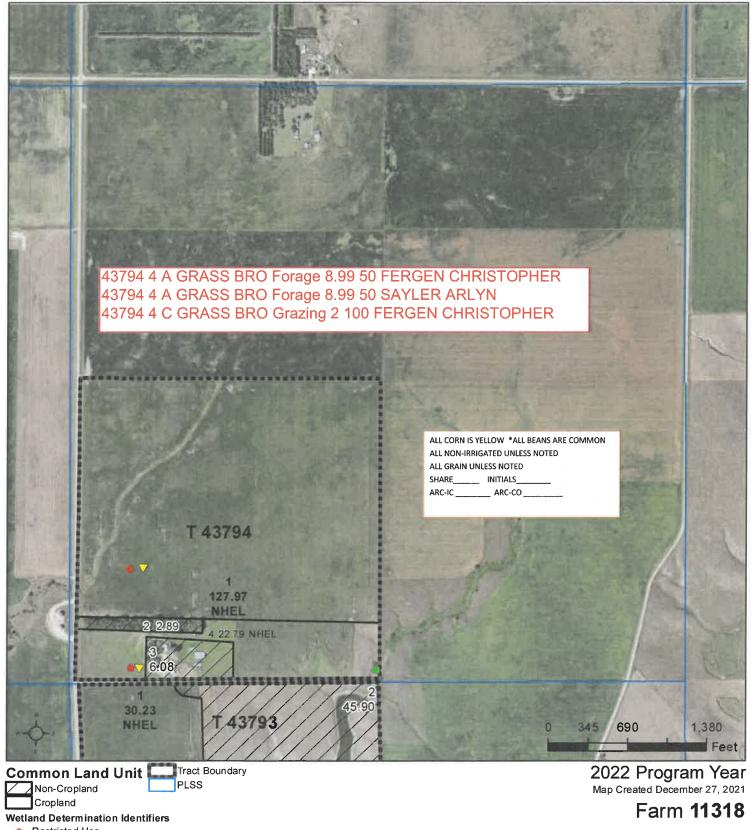
Aerial Map



Field borders provided by Farm Service Agency as of 5/21/2008



United States Department of Agriculture Hutchinson County, South Dakota

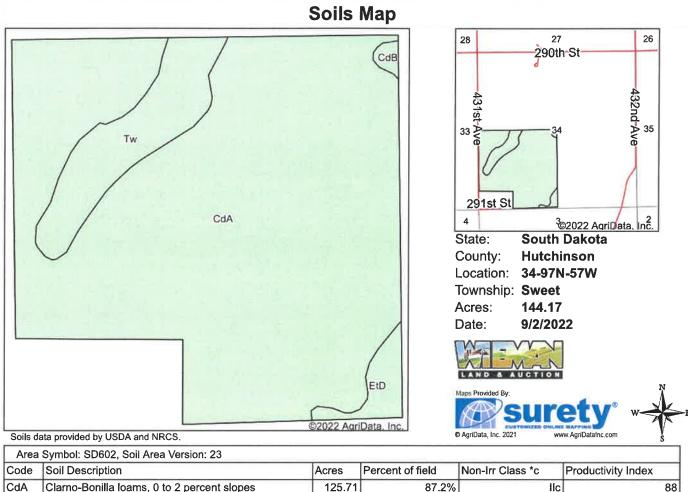


- Restricted Use
- Limited Restrictions
- Exempt from Conservation
- Compliance Provisions

34-97N-57W-Hutchinson

United States Department of Agriculture (USDA) Farm Service Agency (FSA) maps are for FSA Program administration only. This map does not represent a legal survey or reflect actual ownership; rather it depicts the information provided directly from the producer and/or National Agricultural Imagery Program (NAIP) imagery. The producer accepts the data 'as is' and assumes all risks associated with its use. USDA-FSA assumes no responsibility for actual or consequential damage incurred as a result of any user's reliance on this data outside FSA Programs. Wetland identifiers do not represent the size, shape, or specific determination of the area. Refer to your original determination (CPA-026 and attached maps) for exact boundaries and determinations or contact USDA Natural Resources Conservation Service (NRCS).

Soil Map

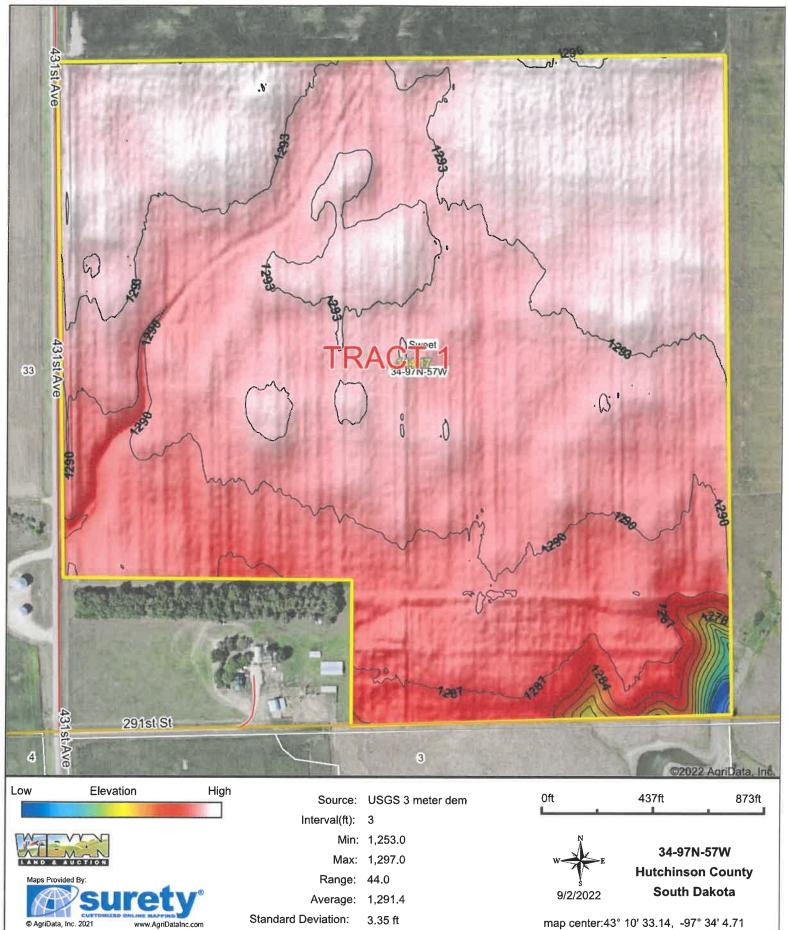


| | | 2.29 | 85.1 | | |
|------|---|-------|------------------|----------------|--------------------|
| CdB | Clarno loam, 2 to 6 percent slopes | 0.70 | 0.5% | lle | 82 |
| EtD | Ethan-Betts loams, 9 to 15 percent slopes | 3.46 | 2.4% | Vle | 30 |
| Tw | Tetonka and Whitewood silty clay loams | 14.30 | 9.9% | IVw | 73 |
| CdA | Clarno-Bonilla loams, 0 to 2 percent slopes | 87.2% | lic | 88 | |
| Code | Soli Description | Acres | Percent of field | Non-In Class C | Productivity index |


*c: Using Capabilities Class Dominant Condition Aggregation Method

Soils data provided by USDA and NRCS.

Topography Hillshade



Field borders provided by Farm Service Agency as of 5/21/2008



Aerial Map



34-97N-57W Hutchinson County South Dakota



Field borders provided by Farm Service Agency as of 5/21/2008

www.AgriDataInc.com

sure

LAND

Maps Provided By:

C AgriData, Inc. 2021

8

ED SAYLER FAMILY LAND AUCTION ADDITIONAL INFORMATION ON IMPROVED TRACT TWO

PHYSICAL ADDRESS

29098 431ST AVE MENNO, SD 57045

DETAILS ON THE HOME

Courthouse records indicate the home was built in 1917 with a large addition to the south added in 1988. At present there is 1827 sq ft of living area on the main and second floors. In approx. 2012 a new steel roof was installed. Home has LP Gas furnace with window AC units. 1000 gal LP tank is owned and will transfer with the deed. Home has been rented for 15+ years and since nobody has first hand knowledge about the home it is being sold in AS IS condition. Room sizes are as follows:

FIRST FLOOR:

| DINING ROOM: | 9 ½ X 13 ½ HARDWOOD FLOORS & BUILT IN STORAGE |
|---------------------------|---|
| LIVING ROOM: | 13 X 21 WITH FRONT DOOR & COAT CLOSET |
| MASTER BEDROOM: | 11 ½ X 21 DOUBLE CLOSETS |
| FULL BATHROOM; | 6 ½ X 11 |
| BEDROOM #2: | 11 ½ X 11 ½ 1-CLOSET |
| KITCHEN: | 12 X 18 BUILT IN WOOD CABINETRY, WAINSCOTING |
| UTILITY ROOM: | 8 X 12 WASHER/DRYER HOOKUPS AMPLE STORAGE |
| ¾ BATHROOM: | 5 ½ X 7 ½ FLOOR IS SOFT BETWEEN BATHROOM & UTILITY ROOM |
| SECOND FLOOR | |
| BEDROOM #3: | 10 X 11 ½ WITH A HALF BATH 4' X 5' |
| BEDROOM #4: | 9 X 10 WITH WALK IN CLOSET |
| BEDROOM #5: | 11 X 12 WITH CLOSET |
| UNFINISHED STORAGE ROOM & | & STORAGE CLOSETS ON 2 ND FLOOR. HARDWOOD FLOORS UNDER |
| CARPET IN BEDROOMS. | |

BASEMENT:

FULL BASEMENT UNDER ORIGINAL HOUSE WITH CRAWL SPACE UNDER ADDITON. (3) FUSE PANEL ELECTRICAL BOXES, PRESSURE TANK FOR CISTERN, BASEMENT DOES RECEIVE WATER IN SPRING OF THE YEAR.

OUTBUILDINGS INCLUDE:

24 X 26 TWO STALL GARAGE DETACHED 28 X 60 QUANSET CEMENT FLOOR OH DOOR 28 X 38 BARN STEEL ROOF 12 X 38 LEAN TO 16 X 38 LEAN TO 20 X 56 OPEN FRONT CATTLE SHED CON. FLOOR 30 X 88 POLE SHED 19 X 88 LEAN-TO 20 X 36 NURSERY BARN 5000 BU. GRAIN BIN (2) 1500 BU. GRAIN BINS 20 X 40 CHICKEN BARN

PROPERTY HAS B-Y RURAL WATER AND OLDER PUMP JACK WELL WITH CONDITON UNKNOWN.



























Aerial Map







Map Center: 43° 9' 41.01, -97° 34' 4.49

3-96N-57W Yankton County South Dakota



0ft



812ft

1624ft

Field borders provided by Farm Service Agency as of 5/21/2008.

USDA **United States**

Department of Hutchinson County, South Dakota Agriculture



Common Land Unit

Non-Cropland Cropland

PLSS

Wetland Determination Identifiers

- Restricted Use .
- ∇ Limited Restrictions
- Exempt from Conservation
- Compliance Provisions

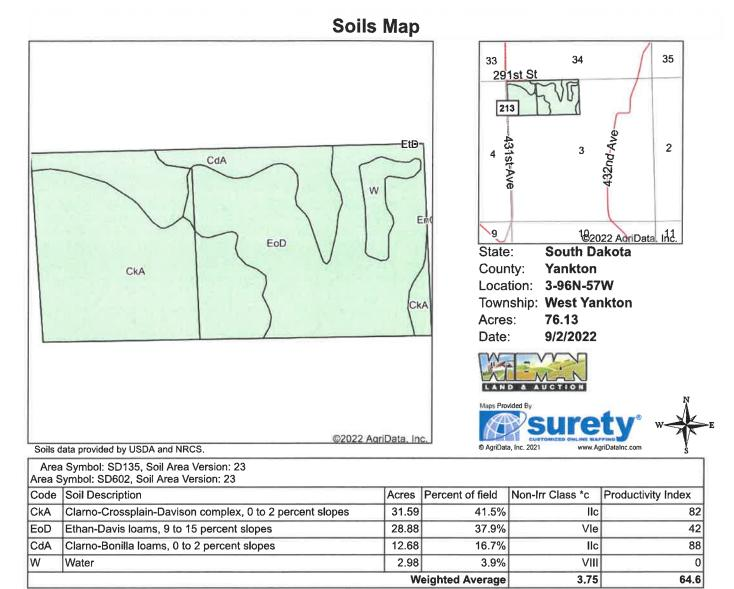
2022 Program Year Map Created December 27, 2021

Farm 11318

3-96N-57W-Yankton

United States Department of Agriculture (USDA) Farm Service Agency (FSA) maps are for FSA Program administration only. This map does not represent a legal survey or reflect actual ownership; rather it depicts the information provided directly from the producer and/or National Agricultural Imagery Program (NAIP) imagery. The producer accepts the data 'as is' and assumes all risks associated with its use. USDA-FSA assumes no responsibility for actual or consequential damage incurred as a result of any user's reliance on this data outside FSA Programs. Wetland identifiers do not represent the size, shape, or specific determination of the area. Refer to your original determination (CPA-026 and attached maps) for exact boundaries and determinations or contact USDA Natural Resources Conservation Service (NRCS).

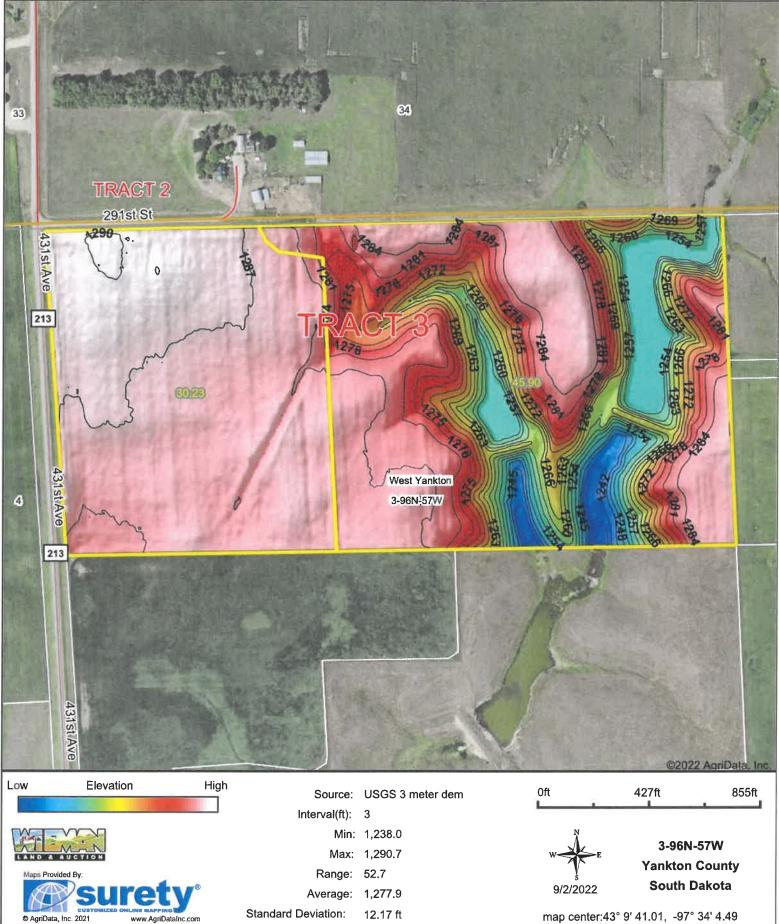
Soil Map



*c: Using Capabilities Class Dominant Condition Aggregation Method

Soils data provided by USDA and NRCS.

Topography Hillshade




Field borders provided by Farm Service Agency as of 5/21/2008

USDA United States Department of Agriculture Farm Service Agency

1 -

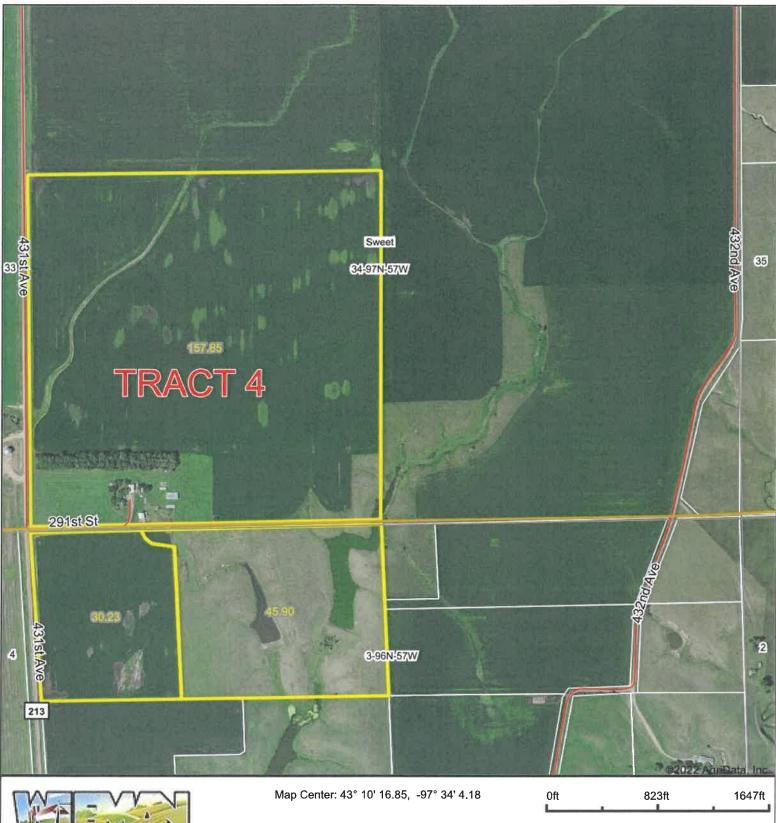
-4



SAYLER EDWARD

FARM NO 5687 Edward & Arlyn Sayler - OW

Aerial Map



34-97N-57W Hutchinson County South Dakota



Field borders provided by Farm Service Agency as of 5/21/2008

AgriDataInc.com

d By

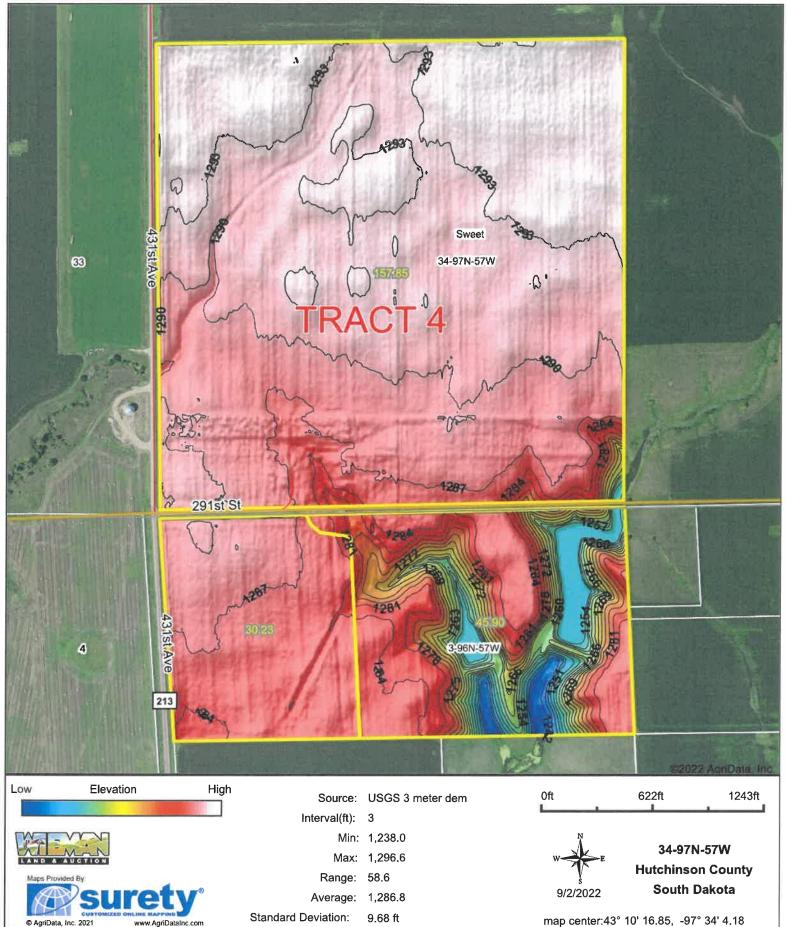
C AgriData, Inc. 2021

| 2/22, 10:33 AM | | Soil Map | | |
|---|--------------|------------------------|---|--------------------------|
| Sc | oils Map | | | |
| CdA CdA Eth CdA | EnC EnC | Acres Date | e: South Da hty: Hutchins tion: 34-97N-5 hship: Sweet s: 233.98 : 9/2/2022 | riDatainc.com |
| Code Soil Description CdA Clarno-Bonilla loams, 0 to 2 percent slopes | Acres 139.55 | Percent of field 59.6% | Non-Irr Class *c Ilc | Productivity Index 88 |
| CkA Clarno-Crossplain-Davison complex, 0 to 2 percent slopes | 31.58 | | lic | 82 |
| EoD Ethan-Davis loams, 9 to 15 percent slopes | 28.88 | | Vie | 42 |
| Tw Tetonka and Whitewood silty clay loams | 14.23 | | | 73 |
| CdA Clarno-Bonilla loams, 0 to 2 percent slopes | 12.68 | | | 88 |
| EtD Ethan-Betts loams, 9 to 15 percent slopes | 3.27 | 1.4% | | 30 |
| W Water | 2.98 | | | C |
| CdB Clarno loam, 2 to 6 percent slopes | 0.81 | 0.3% | | 82 |
| | | eighted Average | | 78.6 |

*c: Using Capabilities Class Dominant Condition Aggregation Method

Soils data provided by USDA and NRCS.

Topography Hillshade

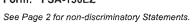


Field borders provided by Farm Service Agency as of 5/21/2008

SOUTH DAKOTA

HUTCHINSON

Form: FSA-156EZ



United States Department of Agriculture Farm Service Agency

FARM : 11318 Prepared : 8/12/22 8:29 AM Crop Year : 2022

Abbreviated 156 Farm Record

| | | : MICHAEL JAS | ON NEUHAR | RTH | | | | | | |
|--|--|--|--|---|----------------------------|------------------|------------------------|--------------------------|--|--|
| arms Associate | ed with Operator | : | | | | | | | | |
| CRP Contract N | umber(s) | : None | | | | | | | | |
| Recon ID | | : None | | | | | | | | |
| Transferred Fro | m | | | | | | | | | |
| ARCPLC G/I/F E | ligibility | : Eligible | | | | | | | | |
| | | | 1000 | Farm Land Da | nta | | | | | |
| Farmland | Cropland | DCP Cropland | WBP | WRP | CRP | GRP | Sugarcane | Farm Statu | s Number Of Tracts | |
| 235.86 | 180.99 | 180.99 | 0.00 | 0.00 | 0.00 | 0.00 | 0.00 | Active | 2 | |
| | | Effective DCP Cropland | Double | Cropped | MPL. | Acre Election | EWP | DCP Ag.Re Activity | l. Broken From Native Sod | |
| 0.00 | 0.00 | 180.99 | C | 0.00 | 0.00 | | 0.00 | 0.00 | 0.00 | |
| | STOCKED TOWN | and strate light | and statistics | | | | and and a state of the | The second second second | The second second | |
| 실종 마양성 | ADOLUTION | | 12.42.78 | Crop Election Cl | noice | 主義 読品の | | | | |
| | ARC Individual | | | ARC County | | | | Soverage | | |
| | None | | | None | | | COR | CORN, SOYBN | | |
| | | | | DCP Crop Da | ta | | | | | |
| Crop Name | | Bas | e Acres | CCC-505 CRP Reduction Acres | | PLC Yield | | HIP | | |
| Corn | | | | 0.00 | | 118 | | | | |
| Corn | | | 41.64 | | 0.00 | | 118 | | | |
| Soybeans | | | 102.26 | | 0.00 | | 36 | | | |
| | | | | | | | | | | |
| Soybeans | | | 102.26 | | 0.00 | | | | | |
| Soybeans | | | 102.26 | | 0.00 | | | 1 | | |
| Soybeans | | | 102.26 | | 0.00 | | | | | |
| Soybeans TOTAL | : 437 | 1 | 102.26 | | 0.00 | | | | | |
| Soybeans TOTAL Tract Number | : 437 : NN | 93 | 102.26 | | 0.00 | | | | | |
| Soybeans TOTAL Tract Number Description | : NN\ | 1 7 93 V 3-96-57 | 102.26 43.90 | | 0.00 | | | | | |
| Soybeans TOTAL Tract Number Description FSA Physical Lo | : NN\ cation : SO | '93 V 3-96-57 JTH DAKOTA/YAN | 102.26 43.90 (TON | | 0.00 | | | | | |
| Soybeans TOTAL Tract Number Description FSA Physical Lo ANSI Physical L | : NNN ocation : SOU ocation : SOU | 1 7 93 V 3-96-57 | 102.26 43.90 (TON | | 0.00 | | | | | |
| Soybeans TOTAL Fract Number Description FSA Physical Lo ANSI Physical L BIA Unit Range | : NNV ocation : SOU ocation : SOU Number : | '93 V 3-96-57 JTH DAKOTA/YANI | 102.26 43.90 (TON (TON | NOTES | 0.00 | | | | | |
| Soybeans TOTAL Tract Number Description FSA Physical Lo ANSI Physical L BIA Unit Range HEL Status | : NNN ocation : SOU ocation : SOU Number : : NHE | '93 V 3-96-57 JTH DAKOTA/YANI | 102.26 43.90 (TON (TON cTON | NOTES | 0.00 | | | | | |
| Soybeans TOTAL TOTAL Tract Number Description FSA Physical Lo ANSI Physical L BIA Unit Range HEL Status Wetland Status | : NNN ocation : SOU ocation : SOU Number : : NHE | 93 V 3-96-57 JTH DAKOTA/YANH JTH DAKOTA/YANH EL: No agricultural c | 102.26 43.90 (TON (TON cTON | NOTES | 0.00 | | | | | |
| Soybeans TOTAL TOTAL Tract Number Description FSA Physical Lo ANSI Physical L BIA Unit Range HEL Status Wetland Status WL Violations | : NNN ocation : SOU ocation : SOU Number : : NHE : Trac : Non | 93 V 3-96-57 JTH DAKOTA/YANH JTH DAKOTA/YANH EL: No agricultural c | 102.26 43.90 (TON (TON cTON | NOTES | 0.00 | | | | | |
| Soybeans TOTAL TOTAL Tract Number Description FSA Physical Lo ANSI Physical Lo BIA Unit Range HEL Status Wetland Status Wetland Status WL Violations Owners | : NNN ocation : SOU ocation : SOU Number : : NHE : Trad : Non : ARL | 1 93 V 3-96-57 JTH DAKOTA/YAN JTH DAKOTA/YAN EL: No agricultural c at contains a wetland e | 102.26 43.90 KTON KTON TON ommodity pla d or farmed w | NOTES | 0.00 | | | | | |
| Soybeans TOTAL TOTAL Tract Number Description FSA Physical Lo ANSI Physical Lo BIA Unit Range HEL Status Wetland Status Wetland Status WL Violations Dwners Dther Producers | : NNN ocation : SOU ocation : SOU Number : : NHE : Trad : Non : ARL | 1 93 V 3-96-57 JTH DAKOTA/YANH JTH DAKOTA/YANH EL: No agricultural c et contains a wetland e YN SAYLER RISTOPHER WILLI/ | 102.26 43.90 KTON KTON TON ommodity pla d or farmed w | NOTES | 0.00 | | | | | |
| Soybeans TOTAL TOTAL Tract Number Description FSA Physical Lo ANSI Physical Lo BIA Unit Range HEL Status Wetland Status Wetland Status WL Violations Dwners Dther Producers | : NNN potation : SOU ocation : SOU Number : : NHE : Trac : Non : ARL : CHF | 1 93 V 3-96-57 JTH DAKOTA/YANH JTH DAKOTA/YANH EL: No agricultural c et contains a wetland e YN SAYLER RISTOPHER WILLI/ | 102.26 43.90 KTON KTON TON ommodity pla d or farmed w | anted on undetermin | 0.00 D.00 | | 36 | | | |
| Soybeans TOTAL TOTAL Tract Number Description FSA Physical Lo ANSI Physical Lo BIA Unit Range HEL Status Wetland Status Wetland Status WL Violations Owners Other Producers Recon ID | : NNN ocation : SOU ocation : SOU Number : : NHE : Trac : Non : ARL : CHF : Non | 1 93 V 3-96-57 JTH DAKOTA/YANH JTH DAKOTA/YANH EL: No agricultural c at contains a wetland e YN SAYLER RISTOPHER WILLI/ e | 102.26 43.90 KTON KTON KTON ommodity pla d or farmed w M FERGEN | anted on undetermin vetland | 0.00 D.00 ned fields | | 36 | GRP | Sugarcane | |
| Soybeans TOTAL Tract Number Description FSA Physical Lo ANSI Physical L BIA Unit Range HEL Status Wetland Status Wetland Status WL Violations Owners Other Producers | : NNN ocation : SOU ocation : SOU Number : : NHE : Trac : Non : ARL : CHF : Non : Non | 1 93 V 3-96-57 JTH DAKOTA/YANH JTH DAKOTA/YANH EL: No agricultural c et contains a wetland e YN SAYLER RISTOPHER WILLIA e DCP Crossing I DCP Cross | 102.26 43.90 KTON KTON CTON commodity pland M FERGEN | anted on undetermin vetland Tract Land Da | 0.00 D.00 ned fields | CR | 36 | GRP 0.00 | Sugarcane | |
| Soybeans TOTAL Tract Number Description FSA Physical Lo ANSI Physical Lo BIA Unit Range HEL Status Wetland Status WL Violations Owners Other Producers Recon ID Farm Land | : NNN cation : SOU ocation : SOU Number : : NHE : Trac : Non : ARL : CHF : Non : Non : SOU : NHE : NON : ARL : NON : SOU : NHE : NON : SOU : NHE : NON : SOU : NHE : NON : SOU : NHE : NON : SOU : NON : SOU : NHE : NON : SOU : NON : SOU : NHE : NON : SOU : SOU : NON : SOU : SOU : SOU : NON : SOU : SOU | 193 V 3-96-57 JTH DAKOTA/YANH JTH DAKOTA/YANH EL: No agricultural c et contains a wetland e YN SAYLER RISTOPHER WILLI/ e DCP Cro 30.2 | 102.26 43.90 43.90 C TON CT | anted on undetermin vetland | 0.00 D.00 ned fields | | 36 | 0.00 | Sugarcane 0.00 Broken From Native Sod | |

| | DCP Crop Data | | 思問問題後、と |
|---------|---------------|--------------------------------|-----------|
| op Name | Base Acres | CCC-505 CRP Reduction Acres | PLC Yield |

SOUTH DAKOTA HUTCHINSON

Form: FSA-156EZ



United States Department of Agriculture Farm Service Agency

FARM: 11318

Prepared : 8/12/22 8:29 AM Crop Year : 2022

Abbreviated 156 Farm Record

Tract 43793 Continued ...

| Corn | | 6.95 | 0.00 | 118 | |
|---------------------------------|---|---------------------|--------------------------------|---------------|----|
| Soybeans | | | 17.08 | 0.00 | 36 |
| TOTAL | | | 24.03 | 0.00 | |
| | | | NOTE | S | |
| | | | | | |
| Tract Number | : | 43794 | | | |
| Description | : | SW 34-97-57 HUTC | HINSON COUNTY LAND | | |
| FSA Physical Location | : | SOUTH DAKOTA/H | UTCHINSON | | |
| ANSI Physical Location | : | SOUTH DAKOTA/H | UTCHINSON | | |
| BIA Unit Range Number | : | | | | |
| HEL Status | : | NHEL: No agricultui | al commodity planted on undete | rmined fields | |
| | | Tract contains a we | | | |
| Wetland Status | : | | tland or farmed wetland | | |
| Wetland Status WL Violations | : | None | tland or farmed wetland | | |
| | - | | tland or farmed wetland | | |
| WL Violations | : | None | | | |

| I ract Land Data | | | | | | | |
|--------------------|-----------------------|------------------------|----------------|------|------|-------------------------|---------------------------|
| Farm Land | Cropland | DCP Cropland | WBP | WRP | CRP | GRP | Sugarcane |
| 159.73 | 150.76 | 150.76 | 0.00 | 0.00 | 0.00 | 0.00 | 0.00 |
| State Conservation | Other Conservation | Effective DCP Cropland | Double Cropped | MPL | EWP | DCP Ag. Rel Activity | Broken From Native Sod |
| 0.00 | 0.00 | 150.76 | 0.00 | 0.00 | 0.00 | 0.00 | 0.00 |

| DCP Crop Data | | | | | |
|---------------|------------|--------------------------------|-----------|--|--|
| Crop Name | Base Acres | CCC-505 CRP Reduction Acres | PLC Yield | | |
| Corn | 34.69 | 0.00 | 118 | | |
| Soybeans | 85.18 | 0.00 | 36 | | |
| TOTAL | 119.87 | 0.00 | | | |

| NOTES | |
|-------|--|
| | |

In accordance with Federal civil rights law and U.S. Department of Agriculture (USDA) civil rights regulations and policies, the USDA, its Agencies, offices, and employees, and institutions participating in or administering USDA programs are prohibited from discriminating based on race, color, national origin, religion, sex, gender identity (including gender expression), sexual orientation, disability, age, marital status, family/parental status, income derived from a public assistance program, political beliefs, or reprisal or retaliation for prior civil rights activity, in any program or activity conducted or funded by USDA (not all bases apply to all programs). Remedies and complaint filing deadlines vary by program or incident.

Persons with disabilities who require alternative means of communication for program information (e.g., Braille, large print, audiotape, American Sign Language, etc.) should contact the responsible Agency or USDA s TARGET Center at (202) 720-2600 (voice and TTY) or contact USDA through the Federal Relay Service at (800) 877-8339. Additionally, program information may be made available in languages other than English.

To file a program discrimination complaint, complete the USDA Program Discrimination Complaint Form, AD-3027, found online at http://www.ascr.usda.gov/complaint_filing_cust.html and at any USDA office or write a letter addressed to USDA and provide in the letter all of the information requested in the form. To request a copy of the complaint form, call (866) 632-9992. Submit your completed form or letter to USDA by: (1) mail: U.S. Department of Agriculture Office of the Assistant Secretary for Civil Rights 1400 Independence Avenue, SW Washington, D.C. 20250-9410; (2) fax: (202) 690-7442; or (3) e-mail: program.intake@usda.gov.

COMMITMENT FOR TITLE INSURANCE SCHEDULE A

Oplinger Abstract & Title, Inc. PO Box 133 Olivet, SD 57052-0133 Telephone: (605) 387-2335 Fax: (605) 387-2337

Office File No.: TI-1462

- 1. Effective Date: August 10, 2022, 8 AM
- 2. Policy or Policies to be issued:
- A. (X)Owner's Policy(6/17/06) (X)Standard Coverage ()Extended Coverage

Amount: To Be Determined.

Proposed Insured: To Be Determined.

B. ()ALTA Loan Policy(6/17/06) ()Standard Coverage ()Extended Coverage

Amount:

Proposed Insured:

3. The estate or interest in the land described or referred to in this Commitment and covered herein is:

FEE SIMPLE

4. Title to the FEE SIMPLE estate or interest in said land is at the effective date hereof vested in:

An undivided 1/3 interest is vested in Jason E. Sayler; An undivided 1/3 interest is vested in Jaime L. Sabers; An undivided 1/3 interest is vested in Corey N. Sayler; as tenants in common.

5. The land referred to in this Commitment is described as follows:

The SW¹/₄ of Section 34, Township 97 North, Range 57 West 5th P.M., Hutchinson County, South Dakota.

Parcel Identification Number: 097.57.34.3000

SCHEDULE A Commitment – Stewart Title Guaranty Company 0042 ALTA Commitment (6/17/06)

SCHEDULE B-SECTION 1

Office File No.: TI-1462 Page 1

Schedule B of the policy or policies to be issued will contain exceptions to the following matters unless the same are disposed of to the satisfaction of the Company.

Defects, liens, encumbrances, adverse claims or other matters, if any, created, first appearing in the Public Records, or attaching subsequent to the effective date hereof but prior to the date the Proposed Insured acquires of record for value the estate or interest or mortgage thereon covered by this Commitment.

GENERAL EXCEPTIONS:

- 1. Rights or claims of parties in possession not shown by the Public Records.
- 2. Any encroachment, encumbrance, violation, variation, or adverse circumstance affecting the Title that would be disclosed by an accurate and complete land survey of the Land and not shown by the Public Records including, but not limited to, insufficient or impaired access or matters contradictory to any survey plat shown by the Public Records.
- 3. Easements, or claims of easements, not shown by the Public Records.
- 4. Any lien, or right to a lien, for services, labor, or material heretofore or hereafter furnished, imposed by law and not shown by the Public Records.
- 5. (a) Unpatented mining claims: (b)reservations or exceptions in patents or in Acts authorizing the issuance thereof; (c)water rights, claims or title to water, whether or not the matters excepted under(a),(b), or (c) are shown by the Public Records.
- 6. Taxes or special assessments which are not shown as existing liens by the records of any taxing authority that levies taxes or assessments on real property or by the Public Records. Proceedings by a public agency which may result in taxes or assessments, or notices of such proceedings, whether or not shown by the records of such agency or by the public records.

C. SPECIAL EXCEPTIONS:

(See Schedule B-Section 2 beginning on next page)

SCHEDULE B-SECTION 1 Commitment – Stewart Title Guaranty Company

SCHEDULE B-SECTION 2

Office File No.: TI-1462 Page 1

SPECIAL EXCEPTIONS:

- 1. Real Estate Taxes for year 2021, in the amount of \$3,565.30, are paid in full.
- 2. Rights of the public in and to the following described parcels of land used for road purposes:
 --The statutory easement for section line road right-of-way.
 --Lot H-1 in the W¹/₂SW¹/₄-34-97-57, as recorded in PC 1-#59(97-57) on August 10, 1951.
- 3. An undivided ½ interest in all oil, gas, and minerals, and rights incidental thereto, as set forth in a document executed by The Federal Land Bank of Omaha, as recorded in Book BG page 352 on December 12, 1942, upon the SW¼-34-97-57; Mineral title has not been further searched and no representation is made as to the present ownership of said rights.
- 4. Easement for the construction, operation, and maintenance of a telephone line or system and rights incidental thereto as set forth in a document granted to BISON STATE TELEPHONE COMPANY (no representation is made as to the present ownership of said easement) affecting a strip of land 12 feet in width with its center line being 75 feet East of the West boundary line of the SW¹/₄-34-97-57, as recorded in Book E1 page 319 on August 31, 1977.
- 5. Easement for the construction, operation, and maintenance of rural water system and rights incidental thereto as set forth in a document granted to B-Y WATER DISTRICT (no representation is made as to the present ownership of said easement) affecting the SW¹/₄SW¹/₄-34-97-57, as recorded in Book E5 page 439 on June 8, 1989.
- 6. Easement for the construction, operation, and maintenance of an electric transmission line or system and rights incidental thereto as set forth in a document granted to EAST RIVER ELECTRIC POWER CO-OPERATIVE, INC. (no representation is made as to the present ownership of said easement) affecting the West 50 feet of the SW¹/₄-34-97-57, as recorded in Book E8 page 213 on February 2, 2009.
- 7. An estate for the life of Edward C. Sayler and Arlyn J. Sayler, also known as Arlyn Sayler, husband and wife, as reserved in document recorded in Book DM page 39 on July 14, 2016. Affidavit of Termination of Life Estate whereby Edward C. Sayler died on September 18, 2016, as recorded in Book M30 page 170 on August 10, 2017.

----- End of Schedule B -----

This Commitment is not valid without Schedule B-Section 1

SCHEDULE B-SECTION 2 Commitment - Stewart Title Guaranty Company





240 ACRES HUTCHINSON COUNTY LAND

WEDNESDAY, NOVEMBER 2ND AT 10:30AM

Auction will be held at the Wieman Auction Facility near Marion, SD

290th S

TERMS: Cash sale on all tracts with a 15% (non-refundable) down payment auction day with the closing on all Hutchinson County Land on December 30, 2022. Yankton County Land will close on January 2nd 2023. Warranty deed to be granted with the cost of title insurance split 50-50 between buyer and seller. Seller to pay the 2022 taxes in full. New buyer will be responsible for all 2023 taxes due in 2024. Property sold subject to owners approval and all easements and restrictions of record. Auctioneers represent the sellers. Remember auction held indoors at the Wieman Auction Facility.

m Service 🤤

ur saviours Church (†

"We Sell The Earth And Everything On It!" 800.251.3111 | Marion, SD | WiemanAuction.com Wieman Land & Auction Inc., 44628 SD HWY 44, Marion SD 57043

